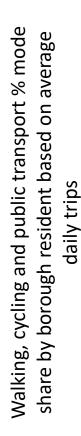
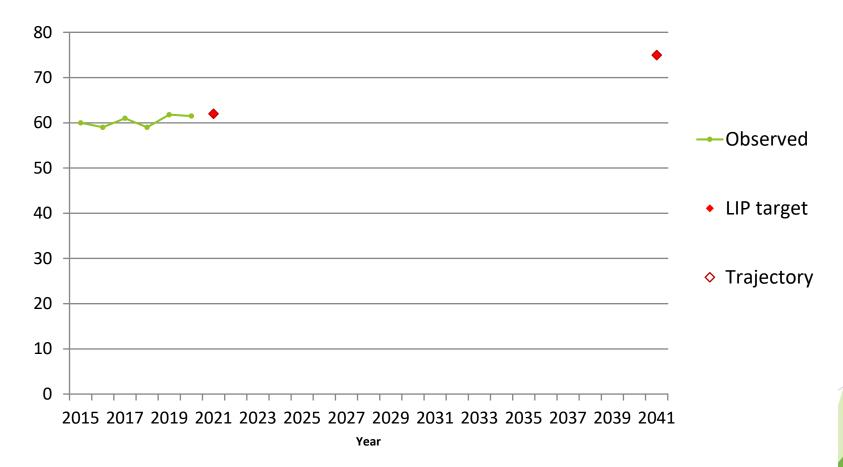
## Active Travel Advisory Group 5<sup>th</sup> October 2021

- Agenda
  - ► LIP data update
  - Proposed 22/23 LIP programme
  - ▶ Update on 21/22 programme
  - Update on cargo bikes
  - ► AOB:
    - ▶ On-street cycle parking
    - ► Bike hangars

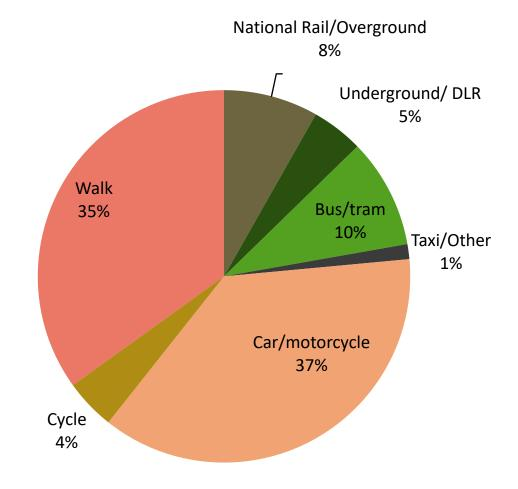
# LIP3 MTS outcomes, 19/20 update: Headline mode share target





#### Mode share

461.8k trips per day



#### Proposed 22/23 LIP Programme

- Boroughwide programmes
  - Speed reduction measures
  - Healthy Routes to Schools (including School Streets)
  - Pedestrian crossing improvements
  - Cycle parking
  - Air quality
  - ► EV chargepoints
- Corridors:
  - ▶ A310 continuation of Strawberry Vale with focus on Ferry Road junction
  - Hampton Court Road permanent scheme focused on safety and cycling
  - ► A305 Apex Corner to St Margarets Road speed reduction with cycling
  - ► London Road Twickenham speed reduction
  - ► A314 Hanworth Road speed reduction
  - Kew Road continuation of cycling scheme
  - Hospital Bridge Road

#### Proposed 22/23 LIP Programme

- Junctions/ spot locations
  - Richmond town centre
  - Broad Lane, Hampton new pedestrian crossing
  - Meadway, Twickenham new pedestrian crossing
  - Rock Lane/ Mill Hill Road
- School schemes
  - St Mary's School Twickenham
  - St Mary's School Hampton
  - Meadlands School Ham
  - ► The Vineyard School Richmond Hill
- Supporting programmes
  - School based programmes
  - Cycle training

### Key questions

- ► The current programme is over-subscribed by around 35% what projects or programmes are key priorities?
- Are we addressing the data that TfL has provided?
- Will this package of programmes help us achieve our aim of more walking and cycling in the borough?
- Are we happy with the geographic spread?
- ▶ What projects (if any) should we add?

